

Mike Matre, ALC, RF, ACF 229.869.1111 mikem@saundersrealestate.com



PROPERTY OVERVIEW



Sale Price	\$395,000
Sale File	\$393,000

OFFERING SUMMARY

Acreage:	225 Acres
Price / Acre:	\$1,756
City:	Lumpkin
County:	Stewart
Property Type:	Land Investment, Timberland

PROPERTY OVERVIEW (SEE MORE DETAIL AT OUR WEBSITE)

The ± 225 acre California Woods 1B tract provides an affordable opportunity to own quality hunting and timberland. Additional contiguous tracts are available for a total offering \pm 803 acres (See California Woods 1A, 2A, 2B in addition to 1B). Final Division lines are negotiable. The \pm 640 acre California Woods East tract (3A & 3B) recently sold in one transaction and is no longer available.

±144 acres of the property is upland cutover that was harvested in 2022 and 2023, providing a blank slate for you to grow natural hardwood and pine, plant pines, convert flatter areas to fields or food plots, or a combination of land uses. Many landowners can qualify for reforestation cost share programs such as EQIP to cover most or all your reforestation costs. Complimenting the recent clearcut are several aesthetic creek bottoms with mature hardwoods and clear running creeks, several areas of mature upland pine and hardwood, and a few small stands of loblolly pine planted in 2014.

229.299.8600 • saundersrealestate.com



SPECIFICATIONS & FEATURES

SPECIFICATIONS & FEATURES

Land Types:	Hunting & Recreation PropertiesLand InvestmentTimberland
Uplands / Wetlands:	± 1 acre of wetlands (based on Federal Wetlands Map).
Soil Types:	Mostly Nankin-Cowarts-Maubila complex. Mostly 15 to 45 percent slopes.
Taxes & Tax Year:	± \$1,118. Property is in the Forest Land Protection Act, a temporary tax covenant.
Zoning / FLU:	Ag
Lake Frontage / Water Features:	1.4 miles of clear running creeks and 0.7 miles of drains (smaller creeks) ±.
Road Frontage:	California Woods Road (± 0.8 miles)
Nearest Point of Interest:	Providence Canyon State Park (Little Grand Canton); Lake Eufaula; Hannahatchee Wildlife Management Area
Current Use:	Timber & hunting.
Potential Recreational / Alt Uses:	Timber & hunting, hunting preserve, off grid living, conversion to fields, conservation, carbon.

Land Cover:

Natural hardwood & pine, pine plantations, cutover, wildlife openings. See timber map.

Survey or Site Testing Reports:

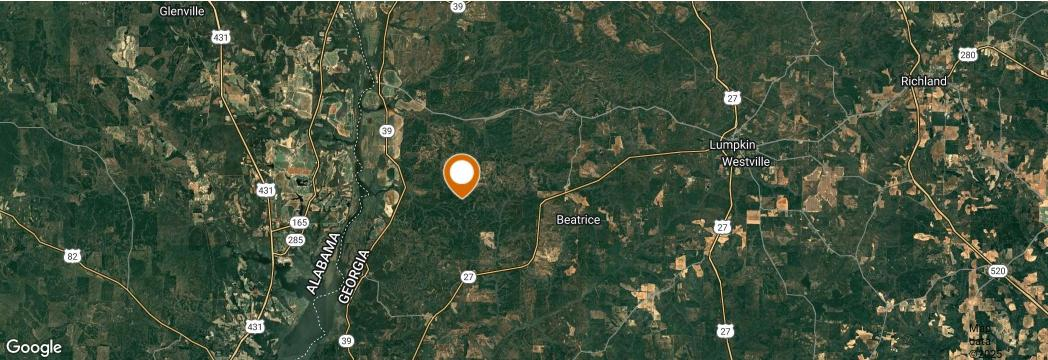
Recent survey. Final division line will need surveyed.

229.299.8600 · saundersrealestate.com



LOCATION & DRIVING DIRECTIONS

Parcel:	020 002
GPS:	32.0278671, -84.9683191
Driving Directions:	From GA 27 travel 2.8 miles up California Woods Rd
Showing Instructions:	Contact listing broker

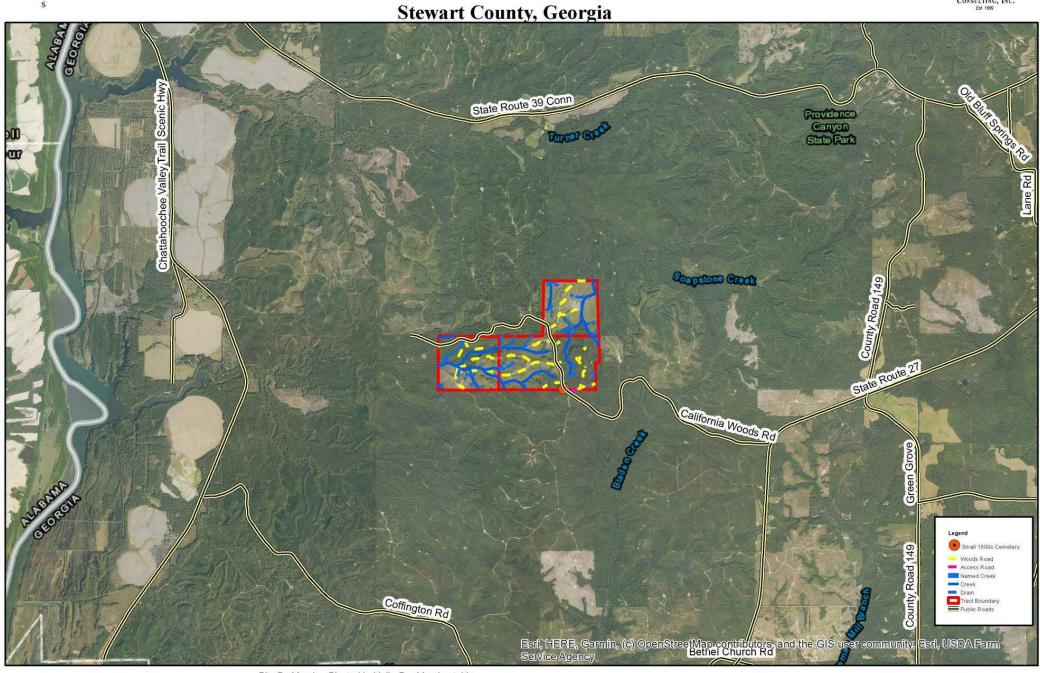


229.299.8600 · saundersrealestate.com



California Woods West (Tracts 1A, 1B, 2A, & 2B) ± 803 Total Acres





Disclaimer: Map boundaries, acres, timber descriptions, and all other map data is not guaranteed. The map is not a survey plat. Mapped in ArcMap 10.5 GIS mapping software. Polygon (stand) acres are gross acres, unless otherwise indicated.

Pltn PreMerch = Planted Loblolly, Pre-Merchantable Nat = Natural Timber UPLb = Uland Planted Loblolly Pine Stand Labels: Top Label is Year Established & Type, Bottom Label is Acres ±. 1950 is an arbitrary estimate of mature timber establishment date.

0 0.5 1 Miles

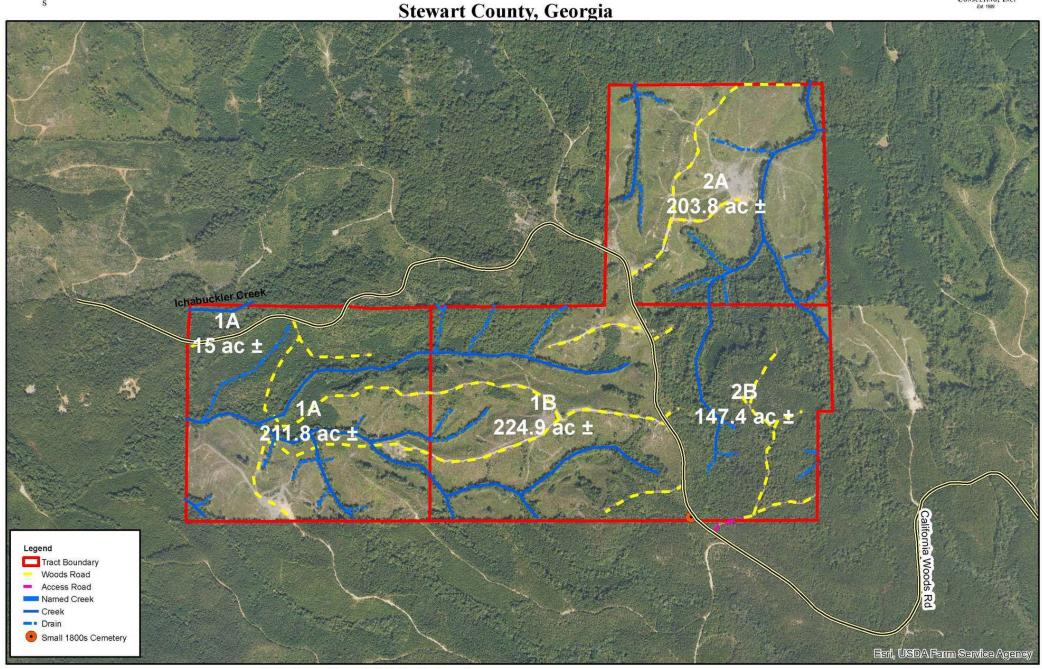
1 inch equals 1 miles 1:63,360 1 in = 5,280 feet www.matreforestry.com Albany GA 229-639-4973

Date: 4/11/2025



California Woods West (Tracts 1A, 1B, 2A, & 2B) ± 803 Total Acres





Disclaimer: Map boundaries, acres, timber descriptions, and all other map data is not guaranteed. The map is not a survey plat. Mapped in ArcMap 10.5 GIS mapping software. Polygon (stand) acres are gross acres, unless otherwise indicated.

Pitn PreMerch = Planted Loblolly, Pre-Merchantable Nat = Natural Timber UPLb = Uland Planted Loblolly Pine Stand Labels: Top Label is Year Established & Type, Bottom Label is Acres ±. 1950 is an arbitrary estimate of mature timber establishment date.

0 660 1,320 Feet

1 inch equals 0.25 miles 1:15,840 1 in = 1,320 feet www.matreforestry.com Albany GA 229-639-4973

Date: 4/11/2025

California Woods 1A 1B 2A 2B

Stewart County, Georgia, 803 AC +/-

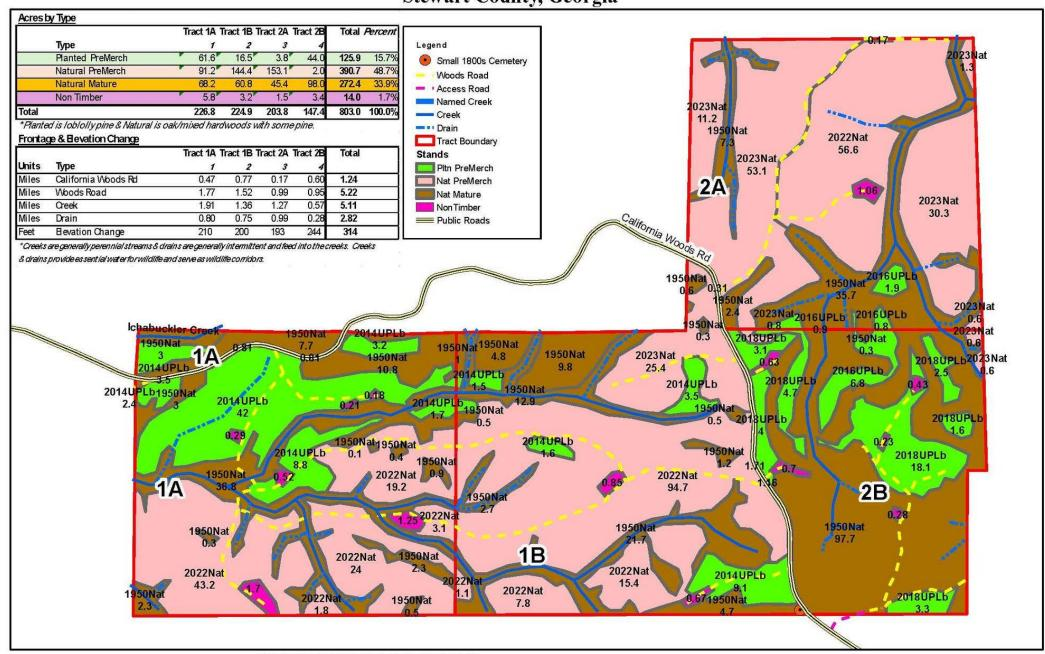






California Woods West (Tracts 1A, 1B, 2A, & 2B) ± 803 Total Acres Stewart County, Georgia





660

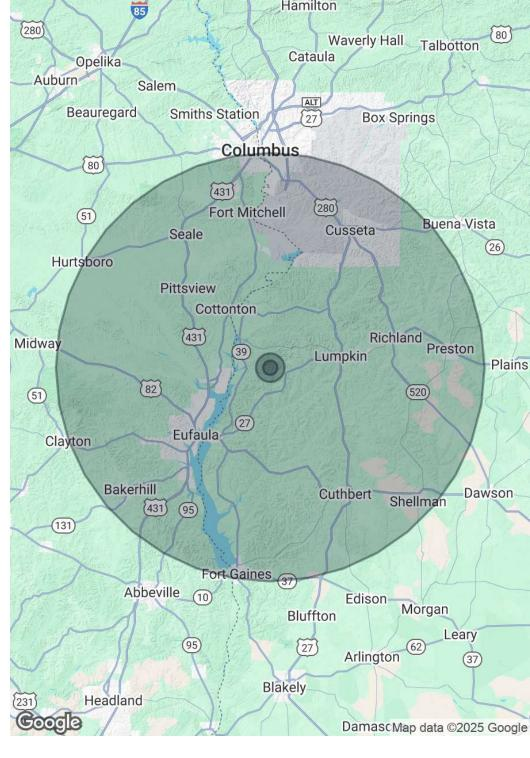
1,320 Feet

Date: 4/15/2025

DEMOGRAPHICS MAP & REPORT

POPULATION	1 MILE	2 MILES	30 MILES
Total Population	0	0	79,470
Average Age	40	40	38
Average Age (Male)	37	37	37
Average Age (Female)	47	47	39
HOUSEHOLDS & INCOME	1 MILE	2 MILES	30 MILES
HOUSEHOLDS & INCOME Total Households	1 MILE 0	2 MILES 0	30 MILES 30,249
Total Households	0	0	30,249
Total Households # of Persons per HH	0	0	30,249

Demographics data derived from AlphaMap



229.299.8600 • saundersrealestate.com











229.299.8600 · saundersrealestate.com

ADVISOR BIOGRAPHY



MIKE MATRE, ALC, RF, ACF

Senior Advisor

mikem@saundersrealestate.com

Direct: 877.518.5263 x464 | Cell: 229.869.1111

PROFESSIONAL BACKGROUND

Mike Matre, ALC, RF, ACF is a Senior Advisor at Saunders Real Estate in Thomasville, Georgia.

Mike currently lives in Leesburg, Georgia with his wife, Joy, and their daughters. Leesburg is located in the heart of Southwest Georgia where land is always in high demand thanks to great wildlife, wildlife habitat, outdoor recreation opportunities, location near the Gulf & Atlantic coasts, soils, water, and markets for timber and agriculture products. Mike grew up in Southwest Georgia in the city of Albany.

Mike specializes in land sales, land acquisitions, land management, land development, land investment analysis, timber sales and appraisal, and complete forestry services. He also runs his own forestry business through Matre Forestry Consulting, Inc., which he founded in 1999.

Mike holds a real estate broker license and a forestry license in Georgia and Alabama. He is also an Accredited Land Consultant, a member of the Association of Consulting Foresters, and a member of the Society of American Foresters. Throughout his career, Mike has become a recipient of the Realtors Land Institute Apex Award, a recipient of the UGA Bulldog 100 Award, and a recipient of the Society of American Foresters Award of Excellence in Forestry. He has a Bachelor of Science in Forest Resources and a Minor equivalent in Real Estate/Business from the University of Georgia. Mike is also an officer at American Baptist Temple church.

EDUCATION

- 1996 Graduate of the University of Georgia Warnell School of Forestry (BSFR)
- Minor Equivalent in Business/Real Estate from the University of Georgia.
- 1990 Graduate of Westover High School in Albany, Georgia

MEMBERSHIPS

- · The Association of Consulting Foresters
- The Society of American Foresters
- The Realtors Land institute Accredited Land Consultant

Saunders Real Estate 203 E Monroe St. Thomasville, GA 31792 229.299.8600

229.299.8600 • saundersrealestate.com



LändReport

2011-2023
BEST
BROKERAGES

One of America's Best Brokerages



APEX 2022 Top
National Producer



Most Influential
Business Leaders



Largest Commercial Real Estate Brokers in Tampa Bay



Ranked 210 on Inc. 5000 Regional List



For more information visit www.saundersrealestate.com

HEADQUARTERS

1723 Bartow Road Lakeland, FL 33801 863.648.1528

ORLANDO

605 E Robinson Street Suite 410 Orlando, FL 32801 407.516.4300

NORTH FLORIDA

356 NW Lake City Avenue Lake City, FL 32055 352.364.0070

GEORGIA

203 E Monroe Street Thomasville, GA 31792 229.299.8600

ARKANSAS

112 W Center St, Suite 501 Fayetteville, AR 72701 479.582.4113















